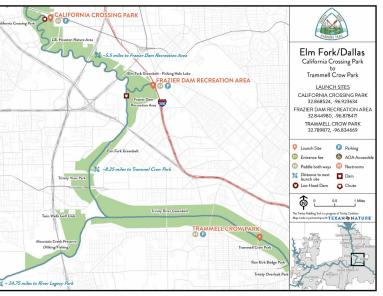




Trinity River Paddling Trail Frasier Dam Recreation Area



Current location: Frasier Dam Recreation Area, Dallas DD: 32.845213° -96.878518°

Next Take-out
Downstream:
Trammell Crow Park,
Dallas. Distance ~ 8
miles / ~3 hrs. Takeout
is on river left.

DD: 32.789872° -

96.834669°

Upstream: California Crossing Park, Dallas

DD: 32.868524° - 96.923634°

River conditions: this section of the river is slow moving. From this location the river is usually slow enough to paddle upstream and back. Hazards: Frasier Dam – <u>DO NOT GO PAST DANGER SIGN – DAM AHEAD!</u>. Exit the Elm Fork into the old river channel on river left. To portage around the Dam take out at the confluence of the Elm Fork and the old river channel on river left and portage around the Dam ~400 yards.





PADDLING TRAIL

http://groundworkdallas.org/













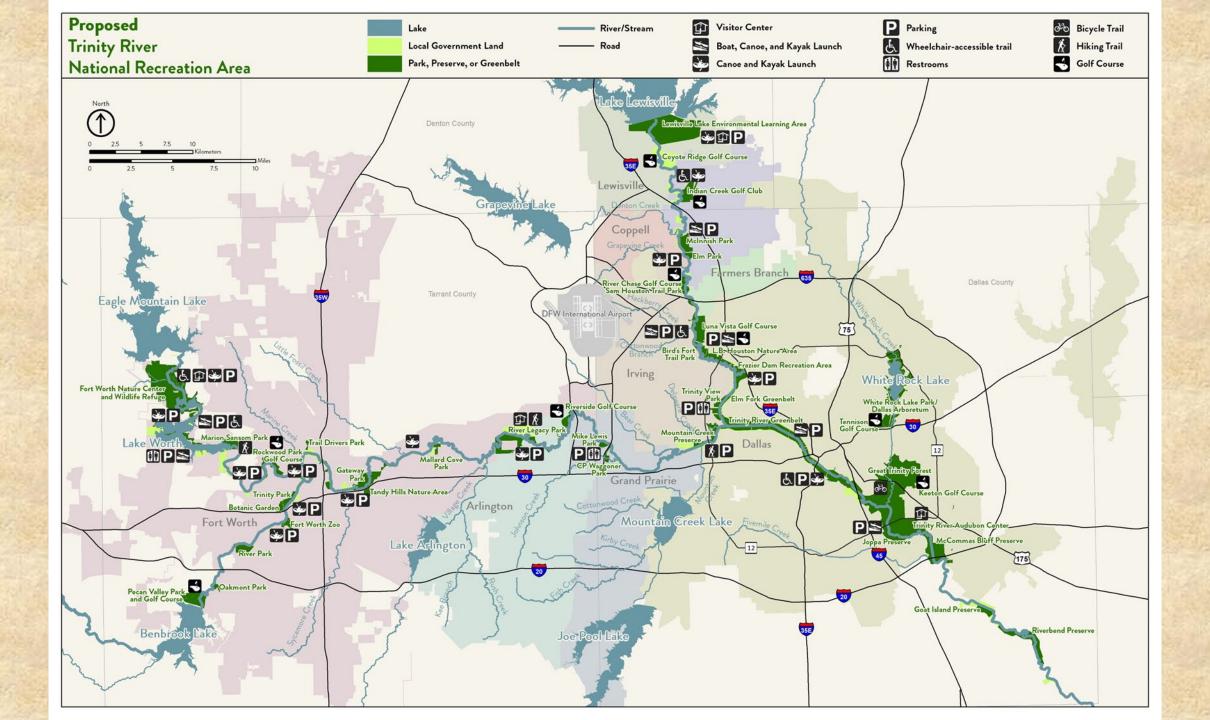


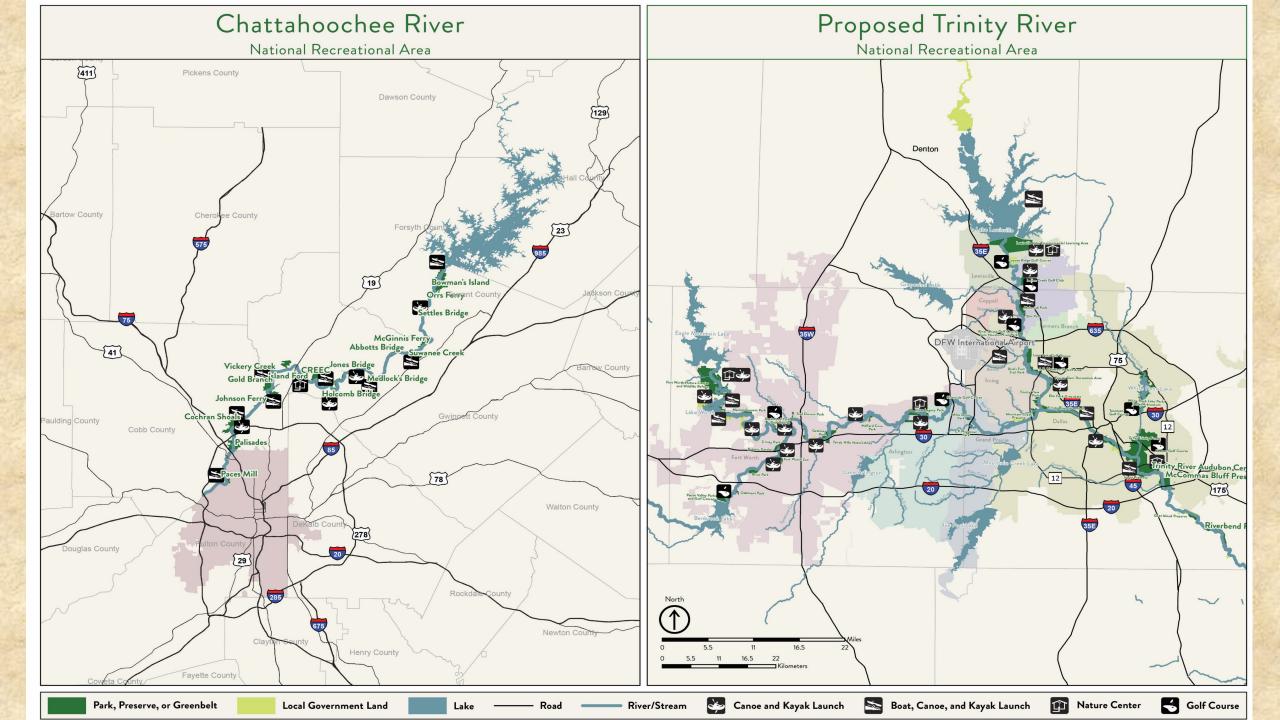













Chattahoochee River

- Geographic size: 10,000 acres
- River Length: 48 miles
- River access: 12 launch sites
- Activity centers: 16 local parks
- Visitor centers: One
- · Golf courses: None
- Bicycle trails: approx. 10 miles
- Botanic gardens: None
- Zoos: None
- · Lakes: None

Trinity River

- Geographic size: 40,000 acres
- River Length: 130 miles
- River access: 21 launch sites
- Activity centers: 33 local parks
- Visitor centers: Four
- Golf courses: Ten
- Bicycle trails: approx. 50 miles
- Botanic gardens: Two
- · Zoos: One
- Lakes: Two



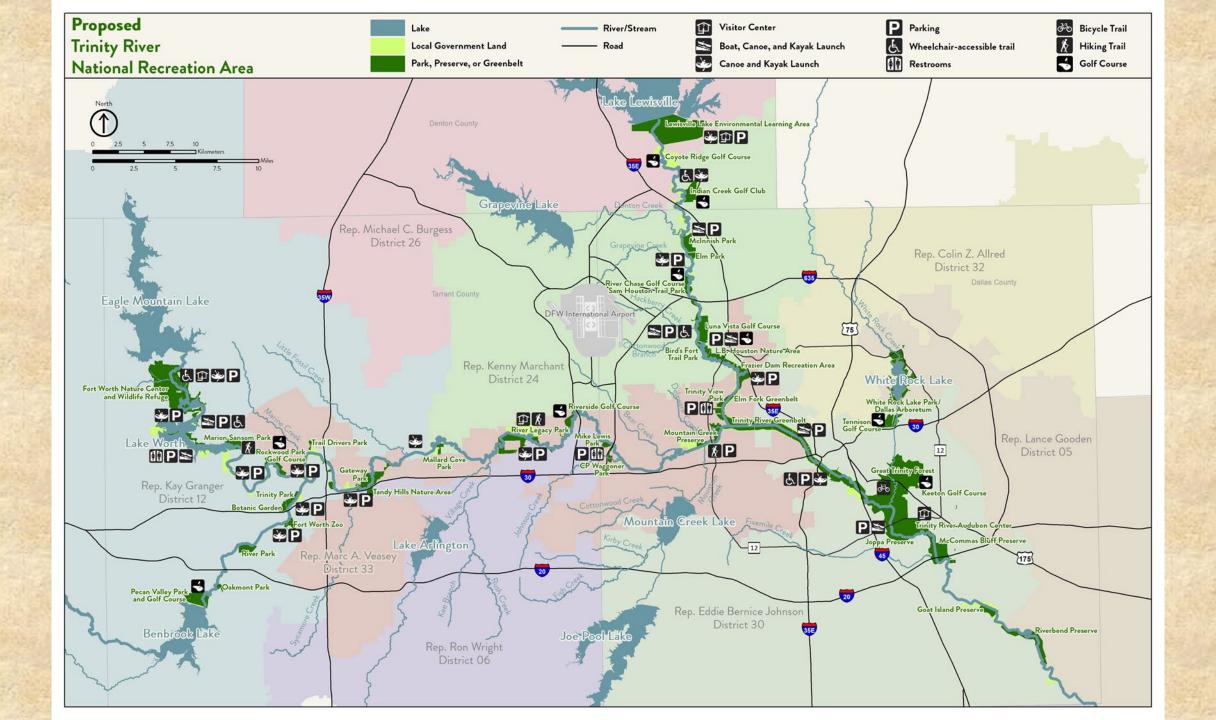
RIVER LEGACY PARK & LIVING SCIENCE CENTER ARLINGTON



FT. WORTH NATURE CENTER FT. WORTH















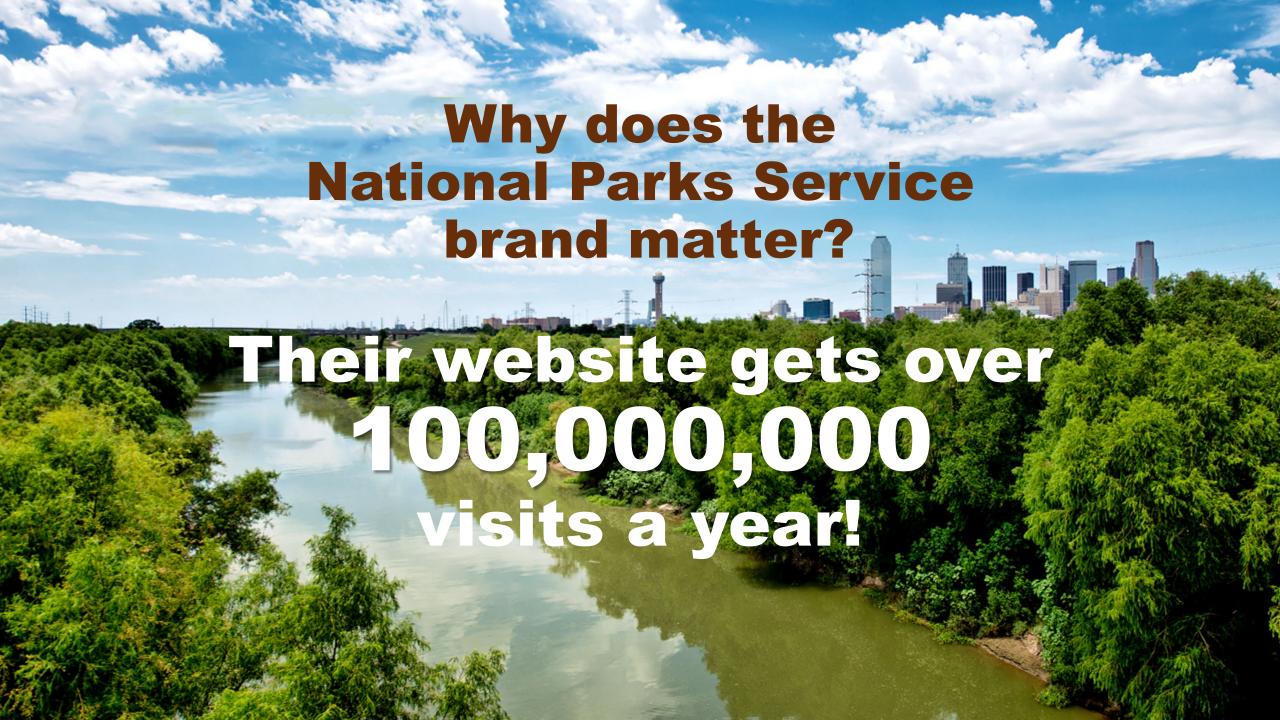






National Parks are Economic Drivers









Help US Power Nature in Dallas

Seeking corporate sustainability partners

